## Neighborhood Meeting Decorum

This neighborhood meeting is required by Lake Oswego Code LOC 50.07.003 prior to C800 submitting its land use application for the Cooks Butte site. The results of the meeting will be made part of the application by C800. In addition to any comments you may wish to make at this meeting, you are encouraged to participate in any public hearing scheduled by the City of Lake Oswego on this issue.

The purpose of this neighborhood meeting is to outline the proposed public safety communications project at Cooks Butte Park and to gather public comment C800 encourages all in attendance to offer comments and ask questions. A successful neighborhood meeting requires that some simple ground rules be followed. These ground rules will ensure that all in attendance are treated in a respectful and courteous manner, and that all who desire to speak will have the opportunity to be heard:

- This is a public discussion, not a debate. The purpose is *not* to win an argument, but to hear about the project and various points of view.
- Everyone is encouraged to participate. You may be asked to share what you think, or we may ask for comments from those who haven't spoken. It is always OK to "pass" when you are asked to share a comment.
- No one or two individuals should dominate a discussion. If you have already voiced your ideas, let others have an opportunity. When you speak, be brief and to the point.
- When you speak, state your name and where you live. In a public meeting, it is
  helpful to know who is speaking as well as where they live in the community.
- One person speaks at a time. Refrain from side conversations. Pay attention to the
  person speaking. If you think you will forget an idea that comes to mind, write it
  down.
- Do your best to understand the pros and cons of every issue. Be as objective and fair-minded as you can be.
- Seek first to understand, not to be understood. Ask questions to seek clarification when you don't understand the meaning of someone's comments.
- **Be respectful.** Please do not engage in any demonstration, booing, handclapping, or otherwise disrupt the neighborhood meeting.

ANYONE UNWILLING TO FOLLOW THESE GUIDELINES WILL BE ASKED TO REFRAIN FROM DOING SO, AND MAY, IN THE SOLE DISCRETION OF THE MODERATOR, BE ASKED TO LEAVE THE MEETING."































# CITY OF MILWAUKIE





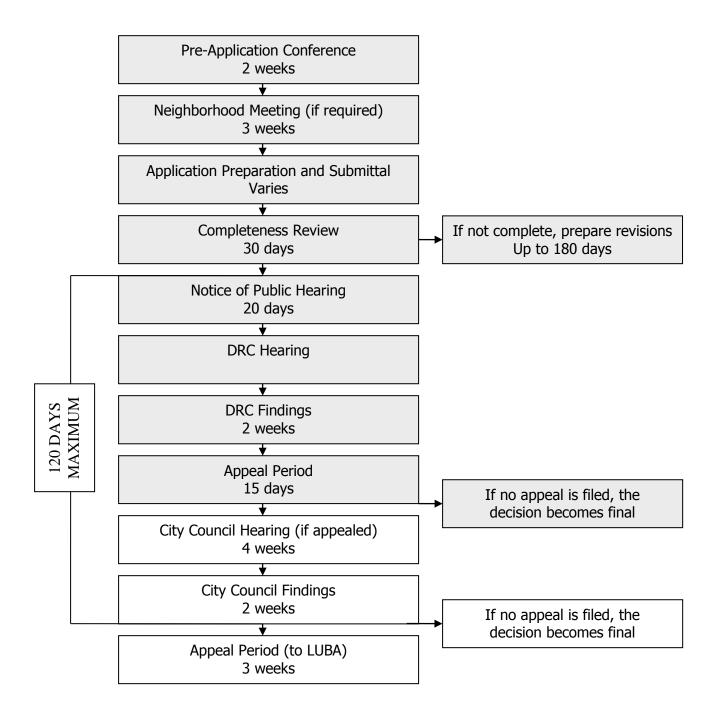


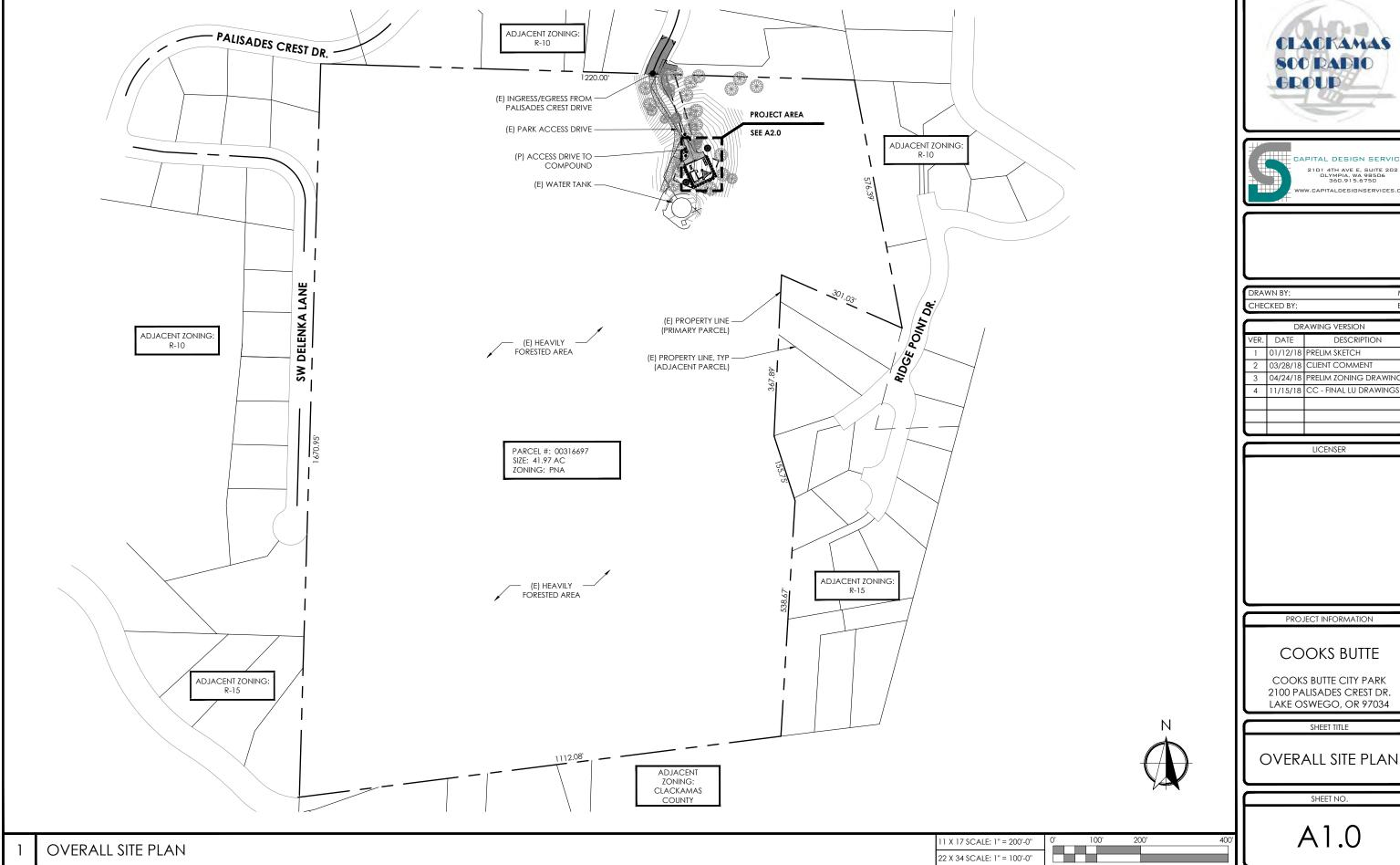




## WHO MAKES THE DECISION

The DRC will make a decision on the CUP application at the public hearing. The application will be evaluated on the basis of the information provided by the applicant, the criteria listed in the pertinent sections of the City's Community Development Code and other codes, public comment, and inspection of the property. Appeals of the DRC's decision can be made to the City Council. The following flow chart identifies the typical review process for CUP applications; however, special circumstances may increase certain processing times.



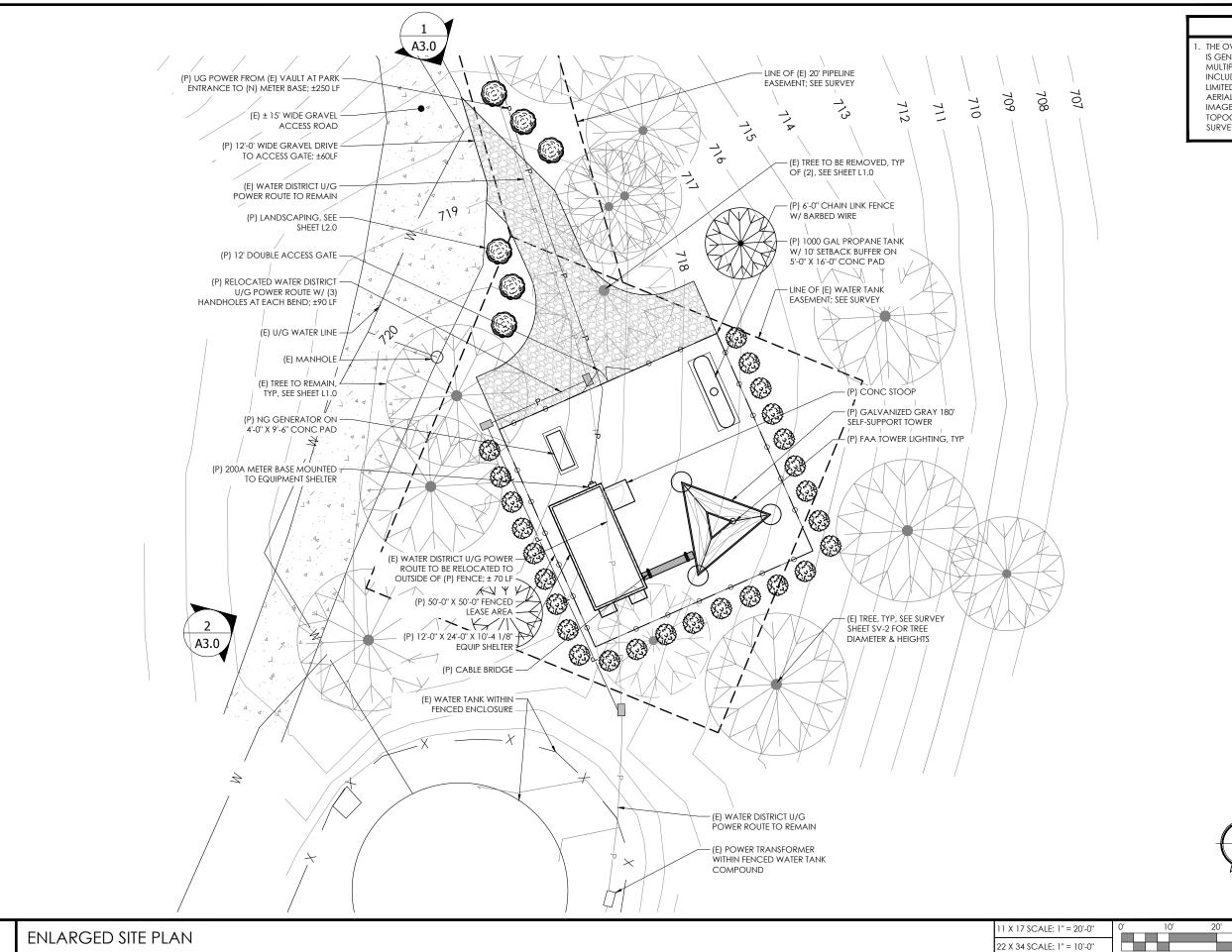






ı	DRAWING VERSION			
	VER.	DATE	DESCRIPTION	
	1	01/12/18	PRELIM SKETCH	
	2	03/28/18	CLIENT COMMENT	
П	3	04/24/18	PRELIM ZONING DRAWINGS	
	4	11/15/18	CC - FINAL LU DRAWINGS	
П				
П				
П				

LAKE OSWEGO, OR 97034



NOTI

1. THE OVERALL SITE PLAN
IS GENERATED FROM
MULTIPLE SOURCES
INCLUDING, BUT NOT
LIMITED TO, GIS MAPS,
AERIAL MAPS, PHOTOS,
IMAGES, AND
TOPOGRAPHIC
SURVEY (IF PROVIDED).





DRAWN BY:	MS
CHECKED BY:	BU

DRAWING VERSION				
VER.	DATE	DESCRIPTION		
1	01/12/18	PRELIM SKETCH		
2	03/28/18	CLIENT COMMENT		
3	04/24/18	PRELIM ZONING DRAWINGS		
4	11/15/18	CC - FINAL LU DRAWINGS		

LICENSER

PROJECT INFORMATION

**COOKS BUTTE** 

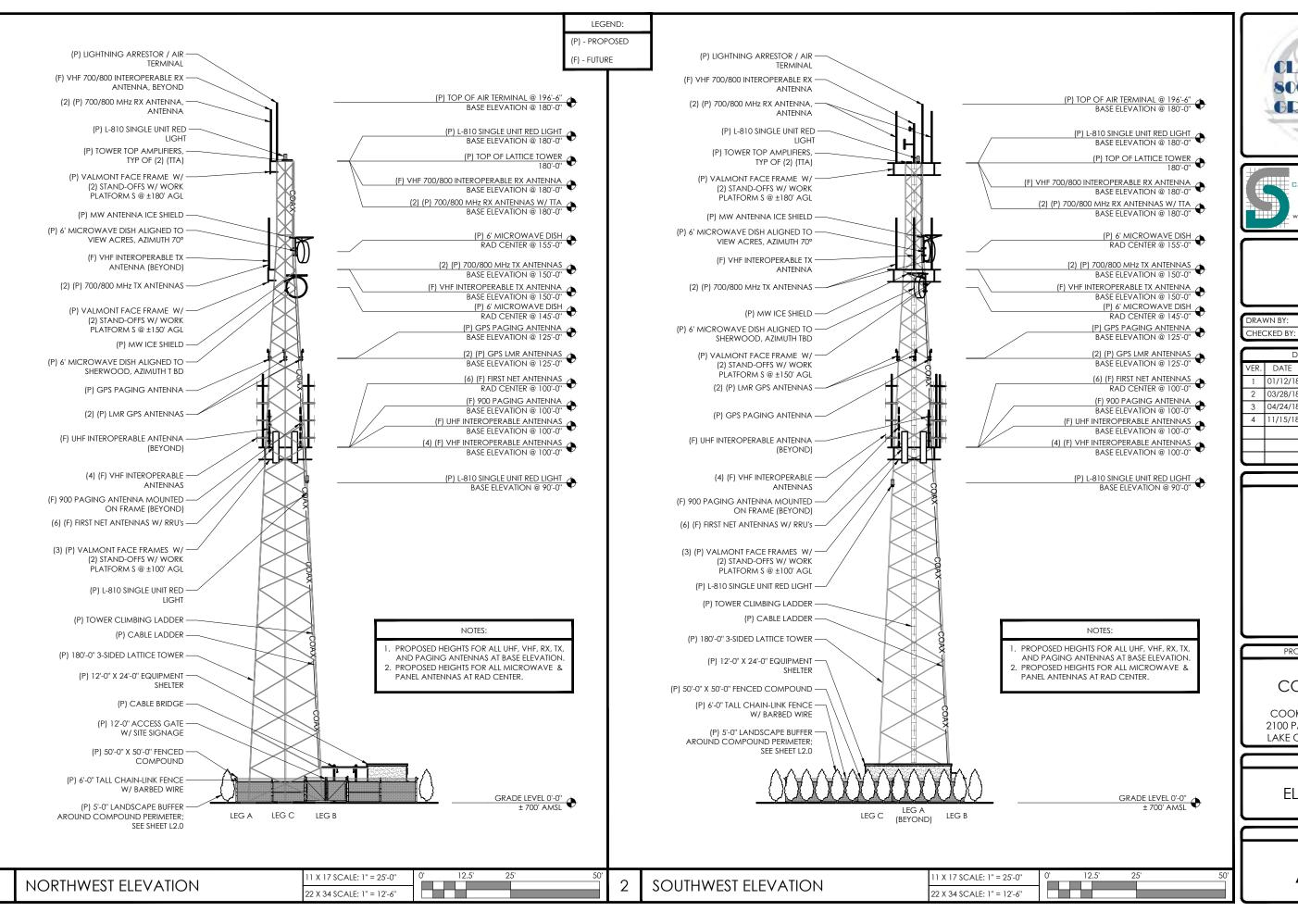
COOKS BUTTE CITY PARK 2100 PALISADES CREST DR. LAKE OSWEGO, OR 97034

SHEET TITLE

**ENLARGED SITE PLAN** 

SHEET NO.

A2.0







DRAWN BY: MS
CHECKED BY: BILL

Drawing Version					
VER.	DATE	DESCRIPTION			
1	01/12/18	PRELIM SKETCH			
2	03/28/18	CLIENT COMMENT			
3	04/24/18	PRELIM ZONING DRAWINGS			
4	11/15/18	CC - FINAL LU DRAWINGS			

LICENSER

PROJECT INFORMATION

**COOKS BUTTE** 

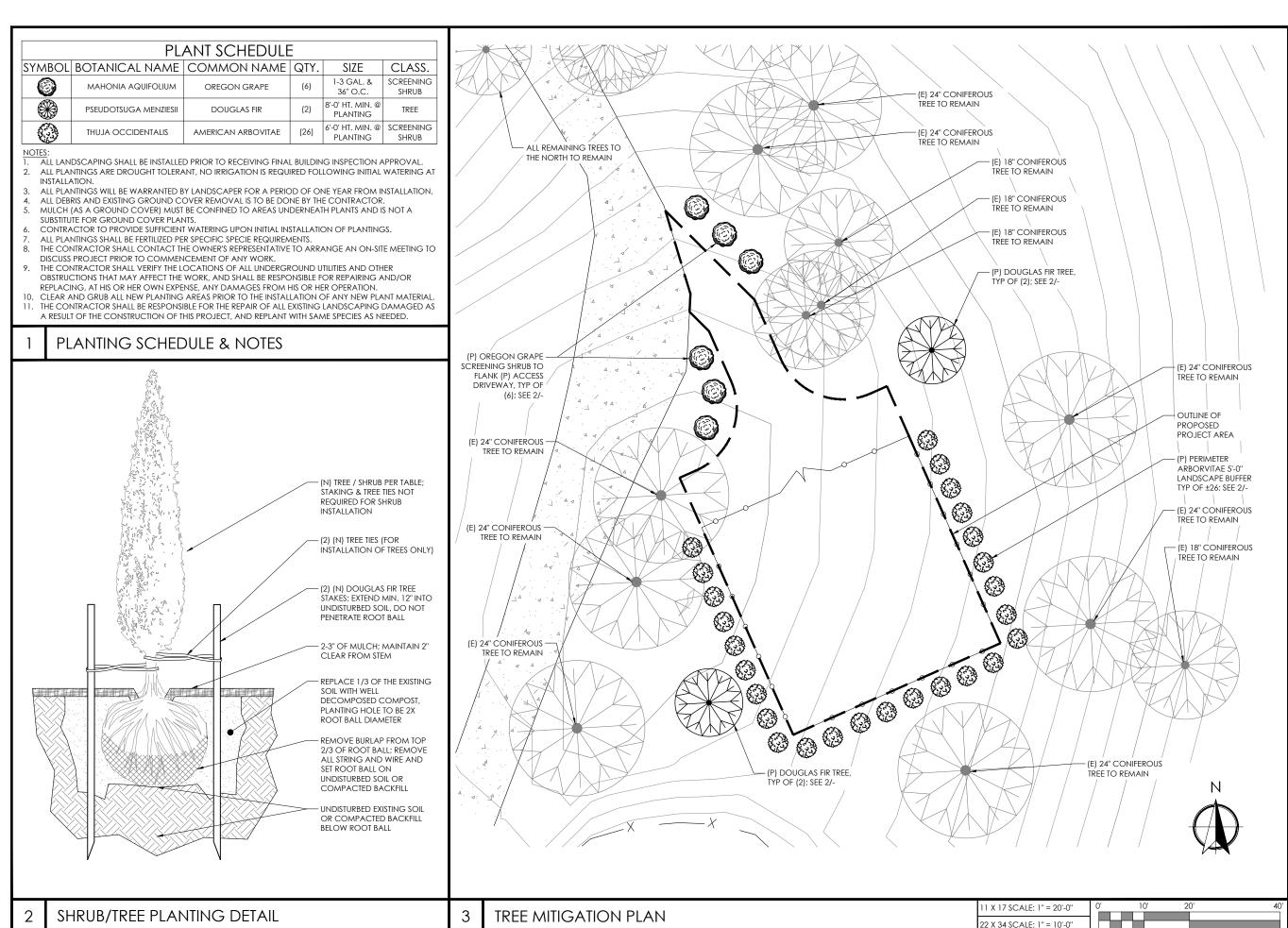
COOKS BUTTE CITY PARK 2100 PALISADES CREST DR. LAKE OSWEGO, OR 97034

SHEET TITLE

ELEVATIONS

SHEET NO.

A3.0







DRAWN BY: MS
CHECKED BY: BU

Drawing version					
VER.	DATE	DESCRIPTION			
1	01/12/18	PRELIM SKETCH			
2	03/28/18	CLIENT COMMENT			
3	04/24/18	PRELIM ZONING DRAWINGS			
4	11/15/18	CC - FINAL LU DRAWINGS			

LICENSER

PROJECT INFORMATION

**COOKS BUTTE** 

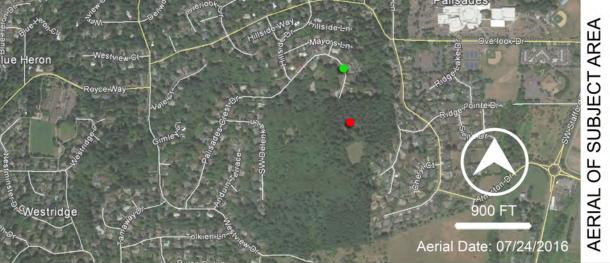
COOKS BUTTE CITY PARK 2100 PALISADES CREST DR. LAKE OSWEGO, OR 97034

SHEET TITLE

TREE MITIGATION
PLAN

SHEET NO.

\_2.0



APPROX. PHOTO LOCATION

APPROX.
 PROPOSED
 TOWER
 LOCATION



**Cooks Butte** 

**Looking South** 







# Existing



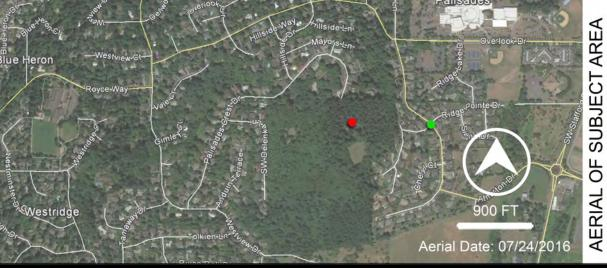
# Proposed

CS Project# CRG-17-0001

### NOTES

1. PM/GC TO VERIFY PAINTING REQUIREMENTS WITH JURISDICTION PRIOR TO ORDERING SUPPORT STRUCTURES, ATTACHMENTS, ANTENNAS, AND OTHER APPURTENANCES.

2. VISUAL IMPACTS WILL BE AFFECTED BY LOCATION AND VISIBILITY OF OBSERVER. THIS DOCUMENT IS FOR PLANNING AND INFORMATION PURPOSES ONLY AND IS CONCEPTUAL. THIS IS SOLELY THE PHOTOGRAPHER'S INTERPRETATION OF THE PROPOSED DEVELOPMENT.



APPROX. PHOTO LOCATION

APPROX.
 PROPOSED
 TOWER
 LOCATION



**Cooks Butte** 

**Looking West** 









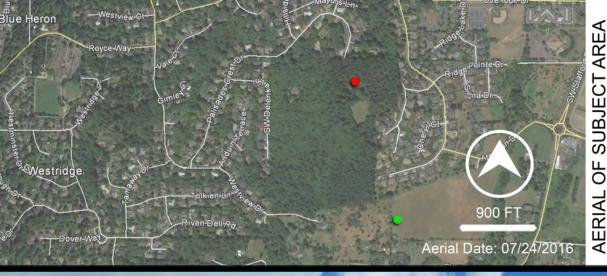
# Proposed

CS Project# CRG-17-0001

### NOTES

1. PM/GC TO VERIFY PAINTING REQUIREMENTS WITH JURISDICTION PRIOR TO ORDERING SUPPORT STRUCTURES, ATTACHMENTS, ANTENNAS, AND OTHER APPURTENANCES.

2. VISUAL IMPACTS WILL BE AFFECTED BY LOCATION AND VISIBILITY OF OBSERVER.
THIS DOCUMENT IS FOR PLANNING AND INFORMATION PURPOSES ONLY AND IS CONCEPTUAL.
THIS IS SOLELY THE PHOTOGRAPHER'S INTERPRETATION OF THE PROPOSED DEVELOPMENT.



- APPROX. PHOTO LOCATION
- APPROX.
   PROPOSED
   TOWER
   LOCATION



**Cooks Butte** 

**Looking Northwest** 



Existing





Proposed

CS Project# CRG-17-0001

NOTES

1. PM/GC TO VERIFY PAINTING REQUIREMENTS WITH JURISDICTION PRIOR TO ORDERING SUPPORT STRUCTURES, ATTACHMENTS, ANTENNAS, AND OTHER APPURTENANCES.

2. VISUAL IMPACTS WILL BE AFFECTED BY LOCATION AND VISIBILITY OF OBSERVER.
THIS DOCUMENT IS FOR PLANNING AND INFORMATION PURPOSES ONLY AND IS CONCEPTUAL.
THIS IS SOLELY THE PHOTOGRAPHER'S INTERPRETATION OF THE PROPOSED DEVELOPMENT.



- APPROX. PHOTO LOCATION
- APPROX.
   PROPOSED
   TOWER
   LOCATION



**Looking East** 









# CS Project# CRG-17-0001

# Proposed

### NOTES

1. PM/GC TO VERIFY PAINTING REQUIREMENTS WITH JURISDICTION PRIOR TO ORDERING SUPPORT STRUCTURES, ATTACHMENTS, ANTENNAS, AND OTHER APPURTENANCES.

2. VISUAL IMPACTS WILL BE AFFECTED BY LOCATION AND VISIBILITY OF OBSERVER.
THIS DOCUMENT IS FOR PLANNING AND INFORMATION PURPOSES ONLY AND IS CONCEPTUAL.
THIS IS SOLELY THE PHOTOGRAPHER'S INTERPRETATION OF THE PROPOSED DEVELOPMENT.









160'

# Cooks Butte City Park

Proposed Structure Height: 180.0' AGL Proposed Antenna Height: 196.5' AGL

Description:

Proposed installation of a new 180' self-support tower with microwave antennas, digital antennas and a pre-fabricated equipment shelter, generator, and propane tank within a new 45' x 50' secure, fenced area.

VIEW 1





Existing Conditions - Looking North

Proposed Conditions - Looking North





Address: COOKS BUTTE CITY PARK 2100 PALISADES CREST DR. LAKE OSWEGO, OR 97034

